PROGRESS IN GEOMODELING AT TNO

vation

Michiel van der Meulen





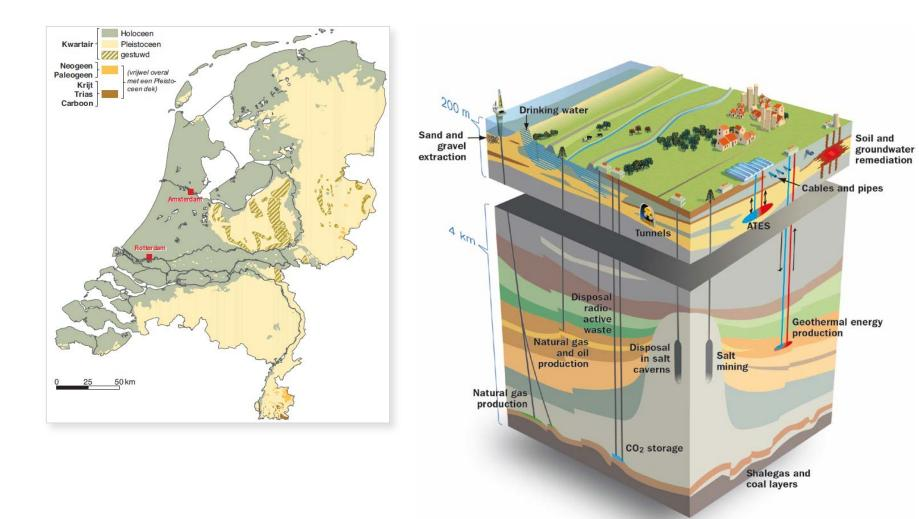
INTRODUCTION

DBP

Demo

- introduction to our work
- progress?
 - > by areal extent
 - quality
 - uncertainty
 - > dissemination

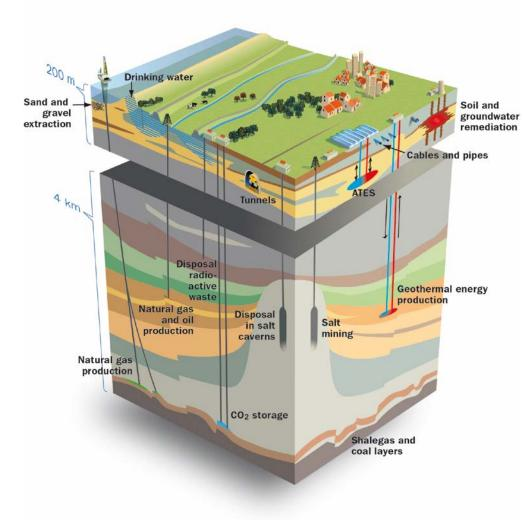






GEOMODELLING AT GDN

- four models
 - nationwide
 - produced systematically
- > disseminated via internet portal

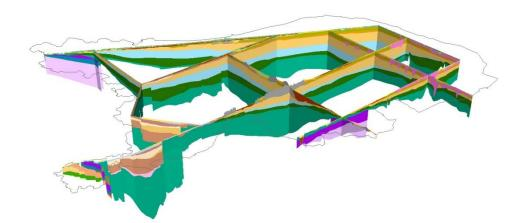




FOUR MODELS

> DGM-deep

- > model type layer model (seismostratigraphic units)
- > areal extent Netherlands, including Dutch sector of North Sea
- > depth range several kilometers
- > application mainly energy
- > data used seismic + deep boreholes
- > investment ~800 k€/a
- > since mid 1980s

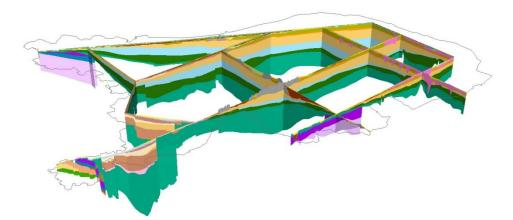




FOUR MODELS

> DGM

- > model type layer model (lithostratigraphic units)
- > areal extent Netherlands (onshore only)
- > depth range several hundreds of meters
- > application mainly groundwater, production of REGIS-II
- > data used 16,500 boreholes
- > investment ~800 k€/a (including REGIS-II)
- > since late 1990s

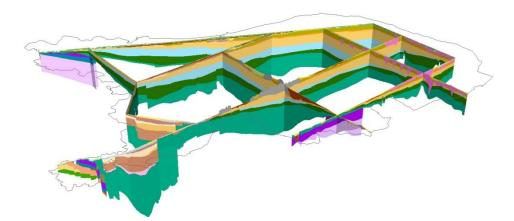




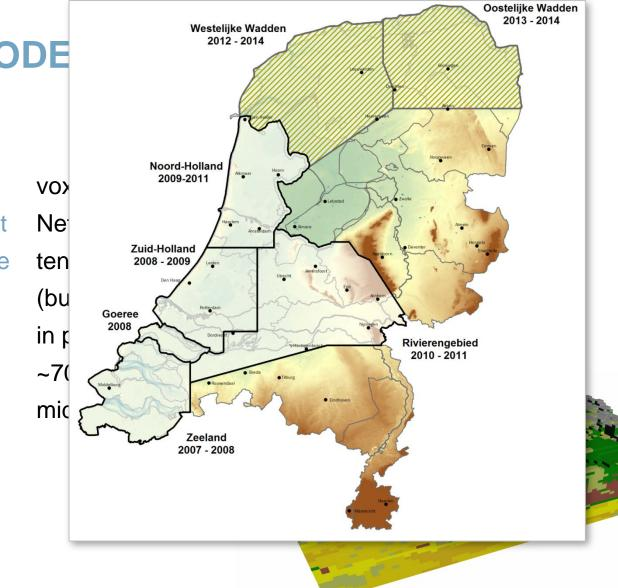
FOUR MODELS

> REGIS-II

- > model type layer model (hydrostratigraphic units + hydraulic parameters)
- > areal extent Netherlands (onshore only)
- > depth range several hundreds of meters
- > application groundwater
- > data used 16,500 boreholes, same as DGM
- > investment ~800 k€/a (including REGIS-II)
- > since early 1990s







FOUR MODE

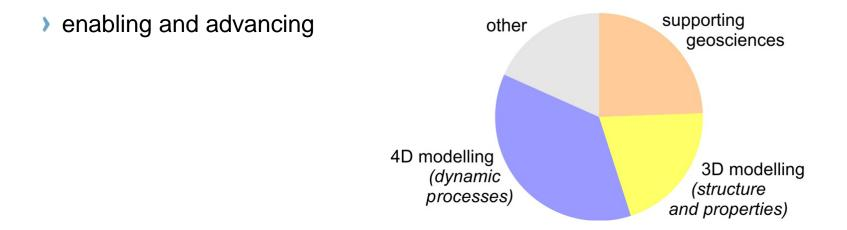
> GeoTOP


- > model type
- > areal extent
- > depth range
- > application
- > data used
- investment
- > since



RESEARCH FOR GEOMODELLING

- supporting geosciences
- > 3D modelling: structure and properties of the subsurface
- > 4D modelling: processes

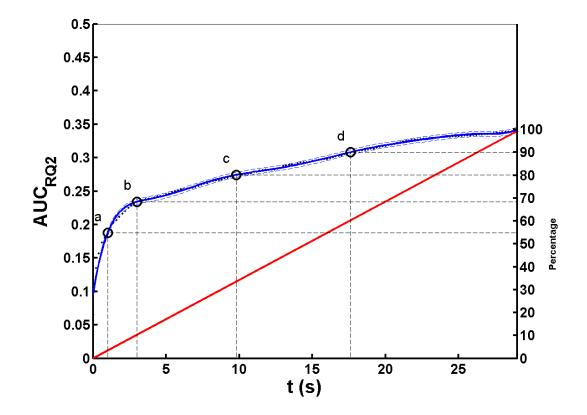








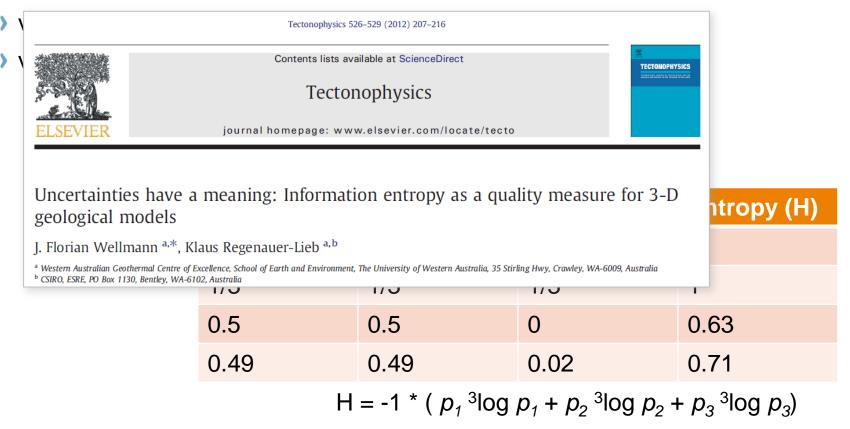







INFORMATION ENTROPY

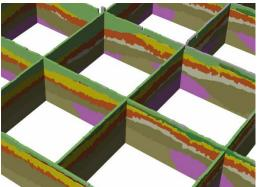
> Measure of uncertainty, with the following properties:





INFORMATION ENTROPY

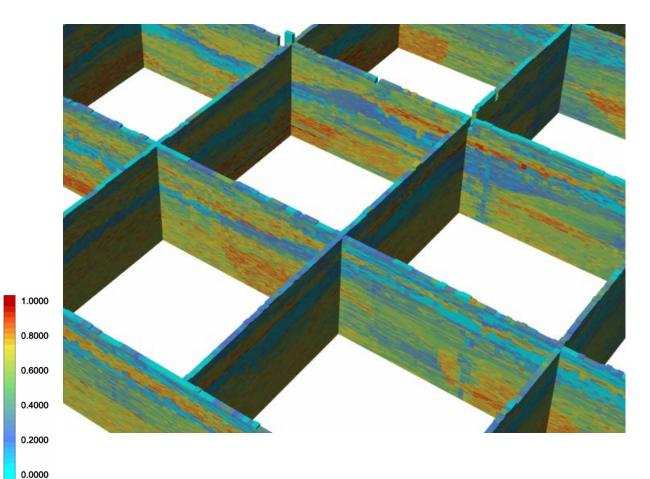





lithostratigraphy



INFORMATION ENTROPY





```
most likely lithoclass
```



